

JuliaEO - Global Workshop on Earth Observation with Julia 2024

### SESSION:

# POS2IDON: PIPELINE FOR OCEAN FEATURES DETECTION WITH SENTINEL-2

Andrea Giusti, Emanuel Castanho AIR Centre

11.01.2024





# What is Marine Debris

Marine debris is defined as any persistent solid material that is manufactured or processed and directly or indirectly, intentionally or unintentionally, disposed of or abandoned into the marine environment



Kikai et al., 2020 Photos: Careline Power



Plastics, metals, rubber, paper, textiles, and other lost or discarded items enter the ocean daily


### One of today's greatest's pollution problems



Marine debris are a strongly related to the **problem of plastic pollution**, since most debris are made of plastic.

They are a threat to the Environment, Navigation safety, Economy and Human health.

Flood events and other catastrophes can lead to great inputs into the ocean.



Video. Thousands of plastic bottles litter beach following catastrophic flood





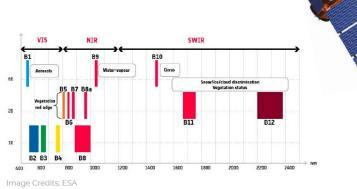
# Spain declares environmental emergency over plastic pellets spillage from ship

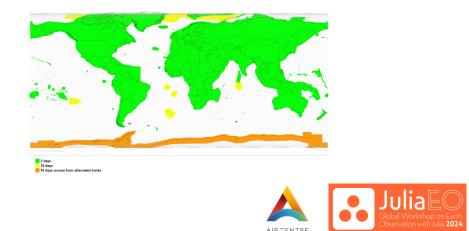


# **Satellite Technologies: Sentinel-2**

### Sentinel 2 provides a revolutionary way to study this...

- free-of-charge
- provides a trade between spatial resolution (10–20 m) and
- revisit frequency (5 days) for most coastal waters.
- has a global coverage.
- Multi-Spectral Instrument covers wavelengths of vis-NIR-SWIR, suitable for detecting and differentiating small floating matters.









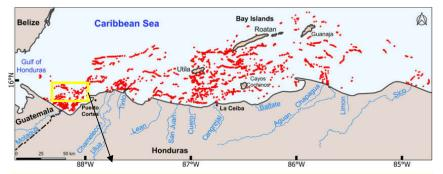




Image Credits: European Space Agency, Katerina Kikaki et.al,2020


- monitor larger areas, as well as remotely, hardto-reach areas
- provide uniform coverage, regular and longer temporal coverage and harmonized data collection
- support **effective monitoring** for management and remediation policies.
- be a cost-effective and replicable solution





## **Ocean Features Detection**


Marine Debris are typically seen as "bright" features...




Date: 18/04/2019 Target configuration: Single target 5x20 m (5x10 m PET and 5x10 m LDPE) Plastic Coverage: 100%


Date: 03/05/2019 Large targets configuration: Four 5x5 m targets; two with PET and two with LDPE Plastic Coverage: 100%







Topouzelis et al., 2020





### Marine Debris



Sea Snot



Macroalgae

Sargassum

Jellyfish



Sea Pumice



Microalgae

Noctiluca

### Shrimp Eggs

Microalgae Cyanobacteria



Tree Pollen














But there are various other "floating features"...



### and more other features in Sentinel-2...







### MARIDA - Marine Debris Archive

dataset based on the multispectral Sentinel-2 (S2) satellite data, which distinguishes Marine Debris from various marine features that co-exist, including Sargassum macroalgae, Ships, Natural Organic Material, Waves, Wakes, Foam, dissimilar water types (i.e., Clear, Turbid Water, Sediment-Laden Water, Shallow Water), and Clouds.



MARIDA: Marine Debris reports across different countries and continents for the period 2015–2021.

https://marine-debris.github.io/

#### RESEARCH ARTICLE

# MARIDA: A benchmark for Marine Debris detection from Sentinel-2 remote sensing data

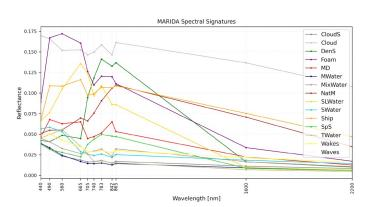
### Katerina Kikakio<sup>1,2</sup>\*, Ioannis Kakogeorgiou<sup>1</sup>, Paraskevi Mikeli<sup>1</sup>, Dionysios E. Raitsos<sup>3</sup>, Konstantinos Karantzalos<sup>1,4</sup>

1 Remote Sensing Laboratory, National Technical University of Athens, Athens, Zografou, Greece,

- 2 Institute of Oceanography, Hellenic Centre for Marine Research, Athens, Anavyssos, Greece,
- 3 Department of Biology, National and Kapodistrian University of Athens, Athens, Zografou, Greece,

4 Athena Research Center, Athens, Greece

\* akikakh@central.ntua.gr





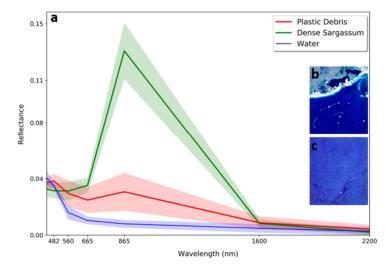


Different spectral signatures for ocean water, floating vegetation (e.g., sargassum, organic matter), floating plastics.

Machine learning techniques can help the discrimination of floating plastic debris from other features.







**Ocean water** – low reflectance **Floating Plastics** – high reflectance w/ flat spectrum **Floating Vegetation** – high reflectance w/ red edge

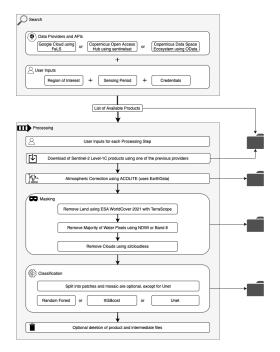
0- Masked Data 1- Marine Debris 2- Dense Sargassum 3- Sparse Sargassum 4- Natural Organic Material 5- Ship 6- Clouds 7- Marine Water SC 8- Sediment-Laden Water 9- Foam 10- Turbid Water





**POS2IDON** is an open-source data pipeline based on Sentinel-2, developed by AIR Centre, for long-term analyses and monitoring of **suspected marine debris accumulations (>10 m)** and **other ocean features**, such as floating organic material.

POS2IDON - Pipeline for Ocean Features Detection with Sentinel-2



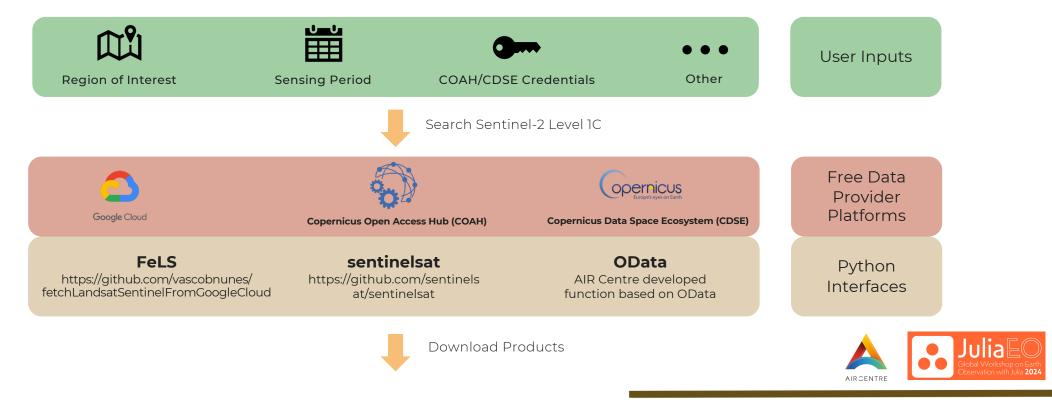


nttps://github.com/AIRCentre/POS2IDON
---------------------------------------

AIRCentre / POS2IDON Public		
Code 📀 Issues 3 👬 Pull requests 🕞	Actions 🖽 Projects 🕕 Security	└─ Insights
🐉 main 👻 🎦 1 branch 🛇 1 tag		Go to file Code -
giustiandrea91 Add files via upload		d2f902f 2 weeks ago 🕥 83 commits
Configs		3 weeks ago
modules	Add files via upload	2 weeks ago
gitignore	Create .gitignore	3 weeks ago
Example-img.png	Some problems uploading image	
README.md	Update README.md	3 weeks ago
🗋 workflow.py		
i≣ README.md		
POS2IDON		
Pipeline for Ocean Features Detection	on with Sentinel-2.	



### Search and Download





### **Atmospheric Correction**

Top of Atmosphere



Rayleigh Atmospheric Corrected



ACOLITE https://github.com/ acolite/acolite

Includes specific inputs that can be changed by more advanced users inside the workflow.py file






### Land, Water Masking

Remove Land and leave Water where the classification will be performed. Uses ESA WorldCover 2021.

Remove some water pixels depending on thresholds to improve classification time. Uses Band 8 or Normalized Difference Water Index (NDWI).



MASKS





### **Cloud Masking**

Remove Clouds using s2cloudless (https://github.com/sentinel-hub/sentinel2-cloud-detector).





MASKS










Sentinel-2 Masked Product





ML Algorithms and Models



### Random Forest

Default model:

- Hyperparameters based on MARIDA  $\mathsf{RF}_{\mathsf{SS+SI}}$ 

- 19 ML features: 'B01', 'B02', 'B03', 'B04', 'B05', 'B06', 'B07', 'B08', 'B8A', 'B11', 'B12', 'NDVI', 'FAI', 'FDI', 'SI', 'NDWI', 'NRD', 'NDMI', 'BSI'

Several variations of the original MARIDA  $\mathsf{RF}_{\mathsf{SS+SI}}$  are presented in the following slides

### XGBoost

Default model: - Hyperparameters based on Cross-Validation - 19 ML features: 'B01', 'B02', 'B03', 'B04', 'B05', 'B06', 'B07', 'B08', 'B8A', 'B11', 'B12', 'NDVI', 'FAI', 'FDI', 'SI', 'NDWI', 'NRD', 'NDMI', 'BSI'

It will not be the focus of this presentation, but POS2IDON supports it

### UNet

#### Default model:

Hyperparameters based on MARIDA Unet
11 ML features: 'B01', 'B02', 'B03', 'B04', 'B05', 'B06', 'B07', 'B08', 'B8A', 'B11', 'B12' More information: <u>Kikaki et al, 2022. MARIDA: A benchmark</u> for Marine Debris detection from Sentinel-2 remote sensing data

It will not be the focus of this presentation, but POS2IDON supports it

Machine Learning Algorithms

Inputs







### **POS2IDON: Models**

	RF			XGBoost		
Class	IoU	Rec	F1	IoU	Rec	F1
MD	0.68	0.83	0.81	0.73	0.84	0.84
DenseS	0.92	0.95	0.96	0.93	0.96	0.96
SpS	0.82	0.90	0.90	0.85	0.90	0.92
NatM	0.73	0.80	0.85	0.75	0.81	0.86
Ship	0.69	0.75	0.82	0.76	0.81	0.86
Clouds	0.93	0.96	0.96	0.97	0.98	0.98
MWater	0.94	0.97	0.97	0.97	0.99	0.98
SLWater	1.00	1.00	1.00	1.00	1.00	1.00
Foam	0.59	0.74	0.74	0.66	0.78	0.80
TWater	0.99	1.00	1.00	0.99	1.00	1.00
SWater	0.93	0.96	0.96	0.96	0.97	0.98
Cyanob	1.00	1.00	1.00	1.00	1.00	1.00
Noctil	0.99	0.99	0.99	0.99	1.00	1.00
Phaeoc	0.86	0.94	0.92	0.91	0.96	0.95
Average	0.86	0.91	0.92	0.89	0.93	0.94


Random Forest and XGBoost ML models show satisfactory metrics. An improved U-NET model is under testing.

Models were trained with an extended version of the MARIDA spectral library, totalizing 14 classes, including Marine Debris, Floating Macroalgae, Ships, Foam, Clear and Turbid Water and Phytoplankton Blooms.

However, challenges are always present in unseen data...

Many other reflective/bright features like plastics exist, foam, clouds, ships. Difficult to differentiate between these features

> Marine Debris Dense Sargassum Sparse Sargassum Natural Organic Material Ship Clouds Foam



# Julia UNET integration into Python

- The UNET model was developed with the Flux.jl package.
- The integration of the model structure into POS2IDON main code in Python is assured by JuliaCall from PythonCall.jl.
- This allows the POS2IDON user to have more machine learning model options and take advantage of Julia's processing capabilities.





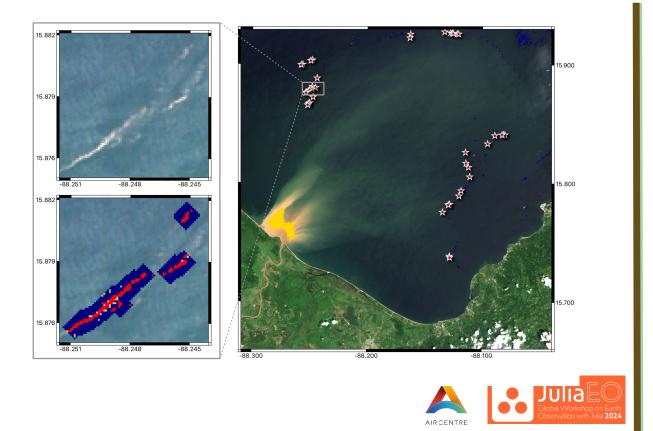




# **POS2IDON: Applications (1)**

**Post-disaster management** after flooding events in heavily polluted regions to direct clean-up activities and assess the input of debris into the ocean. Next figure shows POS2IDON applied to a major plastic debris event in Honduras Gulf in 2020/09/18.

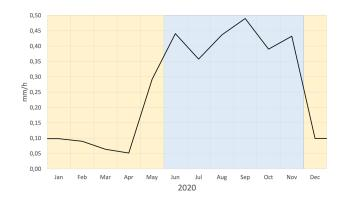
Likely presence of MD (red pixels and dots) detected along the river front. Red stars with white borders are clusters of at least 10 MD pixels at 100 meters distance.




# **POS2IDON: Applications (2)**

**Long-term seasonal analysis** taking advantage of regular Sentinel-2 imagery (5 days) since 2018, useful to better understand patterns and trends in marine debris. POS2IDON is used to analyse Honduras Gulf for all 2020 (72 images).

Dryer seasons (winter and spring) have less debris detection, in agreement with rivers being the major source of pollution.







# Improvements since last JuliaEO



Events in Literature and News



GEOSAT-2 very-high resolution



False-positive marine-debris pixels

Ъ.

ALKOR, Geomar



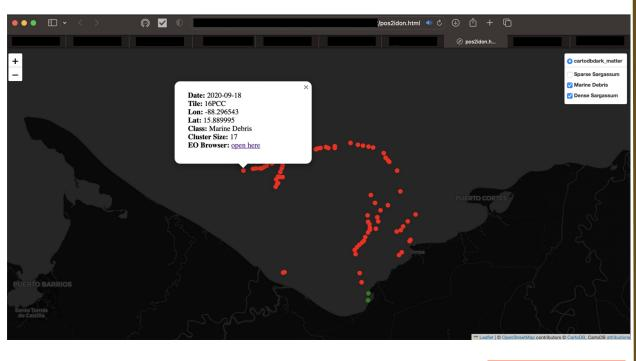
Field Campaign June 2023 (LABPLAS project)





# Improvements since last JuliaEO

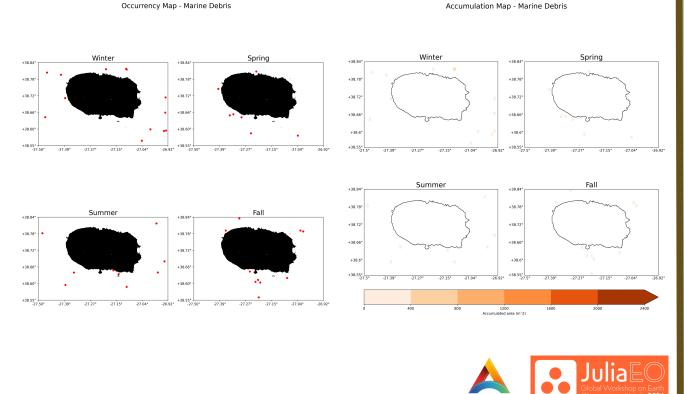
- Support for the new Copernicus Data Space Ecosystem for downloading Sentinel-2 products.
- From JuliaEO23 a collaboration start to train a UNET model in Julia to improve GPU classification speed.
- Integration of the UNET model developed in Julia into the POS2IDON source code in Python;
- Web app prototype to show POS2IDON results (using Python folium, how can Julia facilitate this web development?);





# Improvements since last JuliaEO

- Visualization and analysis of long-term data with density and occurrence maps.
- GEOTIF may not be the most efficient way to save POS2IDON results during longterm analysis (**alternative formats?**).
- Training new models with an expanded spectral library containing more classes such as algae blooms. However, there is still a problem of lack of in-situ data.




AIRCENTR



# **Introduction to Case Study – South Africa Floods 2022**

Our case study is an event of litter discharged to the sea following the April 2022 catastrophic floods in KwaZulu Natal, South Africa.



AIRCENTR

Sentinel-2 RGB image on 13-04-2022

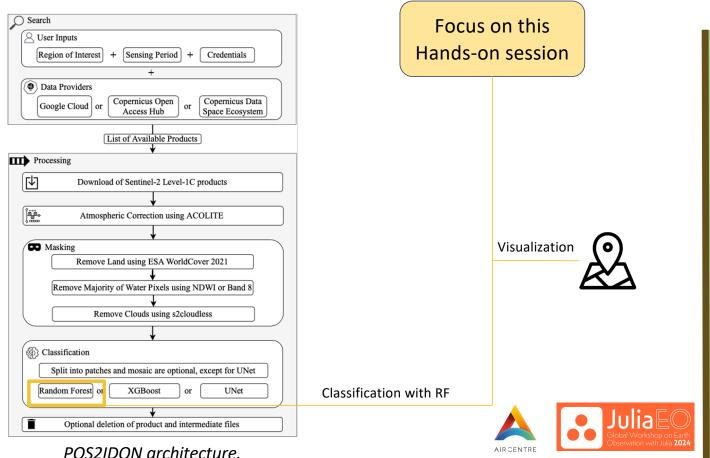
# What will be covered?

The Hands-on session is a simplified version of POS2IDON.

You can access the training material and instructions at:

AIRCentre > JuliaEO24 > notebooks > pos2idon\_results\_demo

In addition, a document with basic instructions was sent to you.






# Some questions you might have

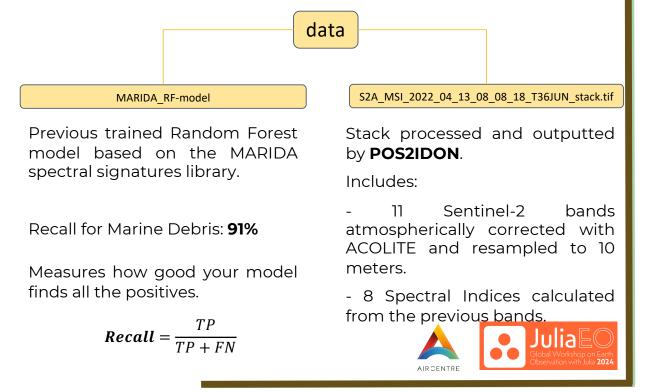
Before we start the Hands-on session, here are some important questions answered:

#### What is Docker?

Docker enables the creation of lightweight, isolated containers for applications and their dependencies. This is valuable because it ensures **consistent environments** and **offers portability**. It streamlines this kind of hands-on sessions by ensuring all participants have a uniform and manageable environment to run a specific project.



### Where does the data used in the exercise come from?





# Let's go!

